## OFFICE OF SURFACE MINING



## NATIONAL MINE MAP REPOSITORY (NMMR)

## What's OSM Doing?

NMMR Five-Year Plan

National Mine Map Initiative

#### NMMR KEY STRATEGIES

- Preserve Our Collection
- Grow Our Collection
- Expand Customer Base
- Achieve Highest Standards Of Quality
- Deliver NMMR Products And Services Efficiently
- Expand Staff And Empower Employees To Improve The NMMR

#### PRESERVE COLLECTION

- DUPLICATE INVENTORY
  - **★**FILM
  - **★**DIGITAL
- SECURE FIREPROOF CABINETS

- OFFSITE BACKUP STORAGE
  - **★NARA Evaluation**

### PRESERVE COLLECTION

133,000—70% coal



### **GROW COLLECTION**

IDENTIFY AND COPY PRIVATE MAP COLLECTIONS

- EXPAND RELATIONSHIPS
  - **★BACKUP STATE COLLECTIONS**
  - **★INSTITUTIONALIZE ARCHIVAL**OF MSHA CLOSURE MAPS
  - **★**ELECTRONIC PERMITTING?

# 6,674 maps in the VPI CONSOL Collection



## Eliminate the Backlog



### MSHA MINE MAPS RECEIVED BY DISTRICT

DISTRICT	NUMBER OF MAPS
1 (W-B, PA)	421
2 (Hunker, PA)	1725
3 (Morgantown, WV)	279
4 (Mt. Hope, WV)	2379
5 (Norton, VA)	2661
6 (Pikeville, KY)	2984
7 (Barbourville, KY)	2129
8 (Vincennes, IN)	185
9 (Denver, CO)	92
10 (Madisonville, KY)	8
11 (Birmingham, AL)	0
TOTAL	12,863

### EXPAND CUSTOMER BASE

- I.D. CUSTOMER NEEDS
- PROMOTE NMMR
  - **★**TECH TRANSFER
  - **★**WEB
  - **★**OTHER

### HIGHEST QUALITY STANDARDS

SECURE RESOURCES FOR:

- **★**MICROGRAPHIC RECORDS
- **★**DIGITAL FILES

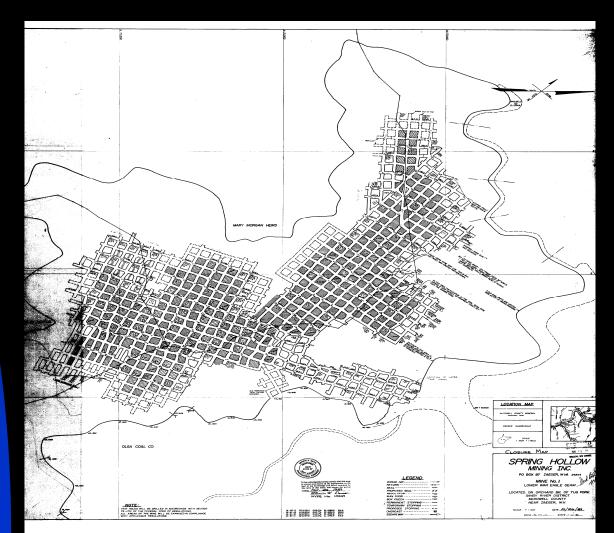
### To scan or not to scan...



## That is the question?



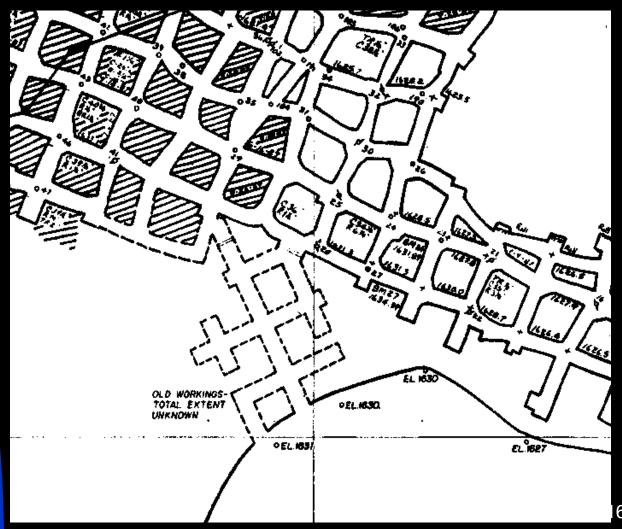
# Resolution, Resolution, Resolution



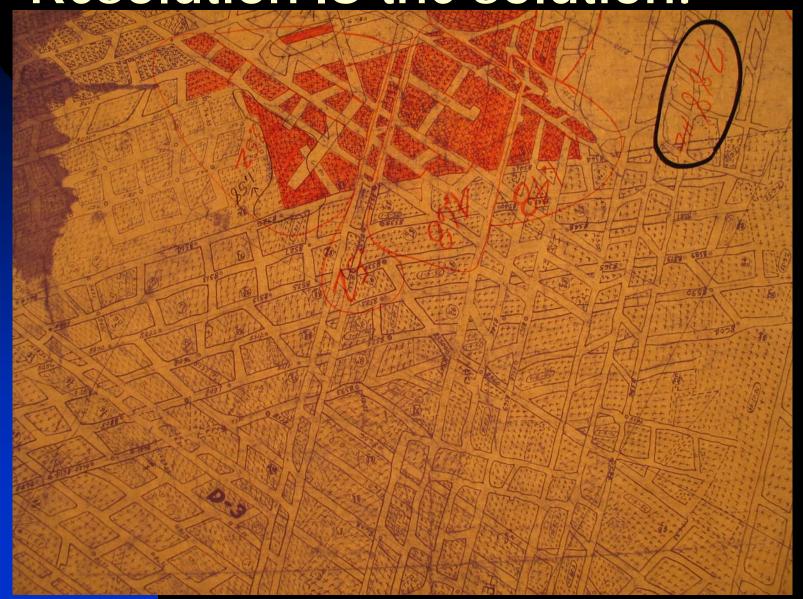
## Micrographics



# Resolution, Resolution, Resolution



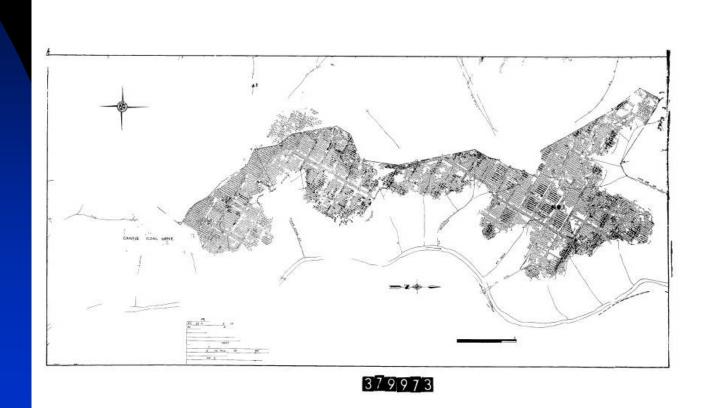
## Resolution IS the solution!



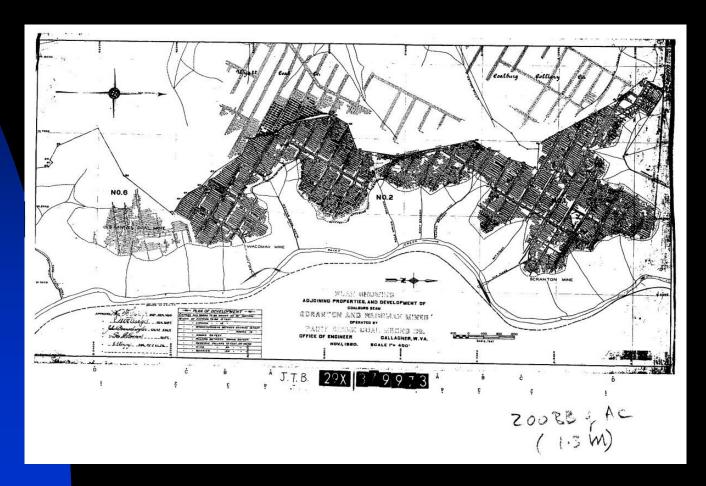
### DIGITAL DILEMMA

- Aperture Card
  - ◆ 400 dpi
  - ◆ 500-1000 year life
- Scan of 24" x 36" or 36" x 48" map
  - ◆ 200 dpi
  - ◆ 35-50 MB
  - Digital lifespan uncertain

## 400 dpi Aperture Card Scan



# Aperture Card print @ 200dpi



# DELIVER PRODUCTS AND SERVICES EFFICENTLY

■ IMPROVE ONSITE CUSTOMER SERVICE

MOVE TO WEB AVAILABILITY

# INCREASE STAFFING; EMPOWER EMPLOYEES TO IMPROVE NIMMR

EMPLOYEE TRAINING

**EMPLOYEE RECRUITMENT** 

# OSM MINE MAP INITIATIVE GOALS

- DEVELOP VOLUNTARY BEST PRACTICES FOR ARCHIVING MINE MAPS
- CREATE CENTERS OF EXCELLENCE
- FACILITATE EXPANDED ACQUISITION OF MINE MAPS
- WIDEN DISTRIBUTION OF MAP PRODUCTS TO CUSTOMERS
- \$\$\$\$\$\$\$!!!!!

#### CENTER OF EXCELLENCE

- PURCHASE STATE OF THE ART PHOTOGRAPHIC EQUIPMENT
- UPDATE DIGITAL SCANNING CAPABILITIES
- EXPAND RELATIONS WITH STATES
- DEVELOP INTERACTIVE WEB SITE

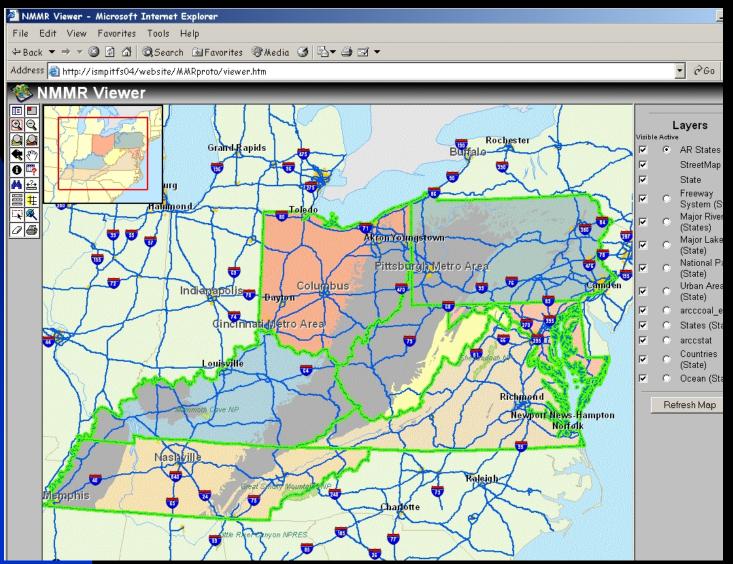
## Obsolete?



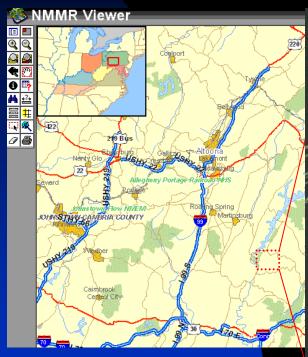
#### WEB-BASED NMMR GIS PROTYPE

- Expand public access to NMMR documents
  - Reduce NMMR employee assistance required from the public
  - Increase time devoted to processing documents
- Provide one site for access to all NMMR and associated digital data
  - ◆ In-house (NMMR, AML)
  - Leverage State Web services/data

### WEB-BASED NMMR GIS PROTYPE



# WEB BASED NMMR GIS PROTYPE





- ArcIMS web services provide easy integration across Web Applications
- OSM and States can "share" data services, incorporating them in their respective applications

